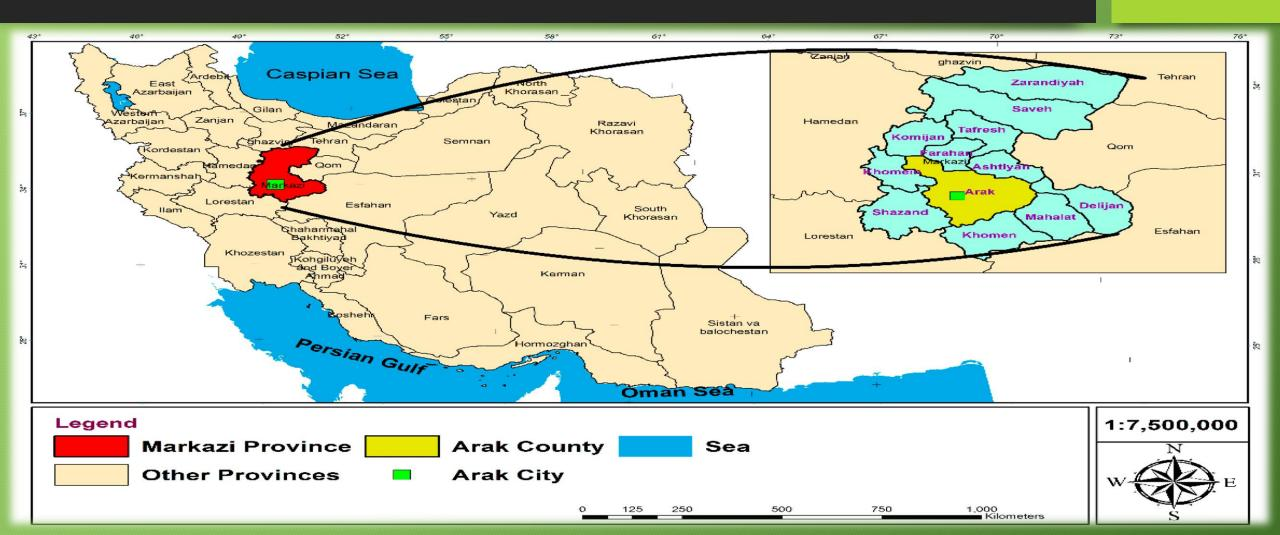


Arak City

Arak is the center of Markazi Province in Iran



Caspian Sea Khorasan South Khorasan Sistan & Baluchesta

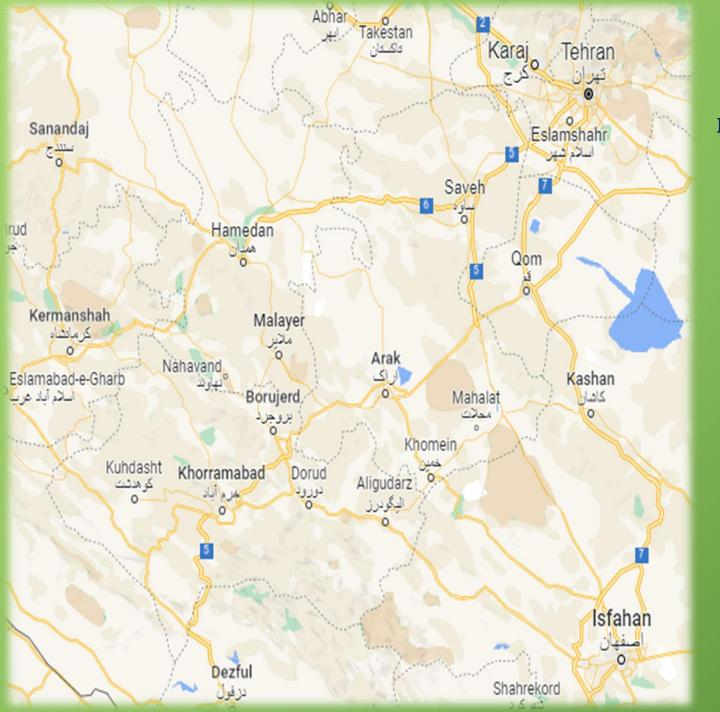
Etymology of Arak city (Toponymy of Arak)

After the defeat of the Sassanid rule (Sassanian Empire) in the early Islamic centuries, the city of Ctesiphon (Tisfoun) and other parts of Iran around the capital, the regions between the two rivers of the Tigris and Euphrates were called Iraq. In the 2nd century AH, the area between Hamadan, Ray and Isfahan was called 'Erāq-e 'Ajam. After the foundation era, the name of the city which was initially called the "military fortress", "Sultan Abad" and "Erāq" city, at the same time as the national railroad began to work in 1316 Hijri Shamsi, was changed to Arak. The term Arāk remains from a name given to the region since the medieval period. It derives from Arabic al-Irāq, meaning "edge". The word "Arak" comes from the old persian term meaning "Smooth .Land"



Climate Geography:

Arak, the capital of Markazi
Province, is located 288 km
from Tehran. It lies at 49° 41'
east longitude and 34° 5' north
latitude, 284 km southwest of
Tehran. Arak is the capital of
the Markazi province. (The
word Markazi means central in
Persian).




The city is bounded on the north by the city of Saveh, on the northwest by Hamadan, on the west by the cities of Malayer, Khomein and Aligudarz, on the east by Mahallaat and on the northeast by Tafresh and Ashtian. The area of Arak is 7178/98 square kilometers, which approximately included 24.4% of the total area of the Markazi province.






The weather in Arak is very changeable; Often times, the winters are very long and last for 4 to 6 months. Spring and autumn are short seasons, summer is coming in July and August. The duration of frosty days varies from 65 to 120 days in different years. The annual rainfall varies between 230_638 mm per year. The annual average rainfall is about 300 mm.



Language:

Before the city of Arak was built, people in the area spoke in various dialects such as Tati in the region of Vafs. After the creation of the city of Arak and the migration of people from different regions to the city, these dialects mixed together and created a special dialect.



However, with the advent of the mass media, the dialect also declined; Arak people currently do not speak with a particular accent, but in the surrounding villages and the city itself, the aged people speak almost with the old accent.

Sarough Carpet

Industry and Economy:


The presence of various factories and industries in the region of Arak, as well as being the center of the province, has attracted industrial and service activities in Arak. Carpets are the main handicrafts of this city, while the Sarouq carpet has a special reputation.



Arak is one of the industrial cities in Iran, which ranked first in terms of the variety of industrial products, because of the presence of key industries, it is ranked second, and is generally considered the fourth industrial pole of the country.



The country's first aluminum production plant (IRALCO), the country's first wagon and locomotive manufacturing plant (Wagon Pars), the country's first combine plant, (Combine Sazi-e Iran), the largest manufacturer of power transmission rack in the Middle East (AVANGAN), the first testing station of power transmission racks in the Middle East and Asia and the country's first solar school lies in the city.



The city is also known as the first provincial green area in the country due to the completion of gas supply plans. Because of the various key industries in Arak, this city is called the industrial capital of Iran.

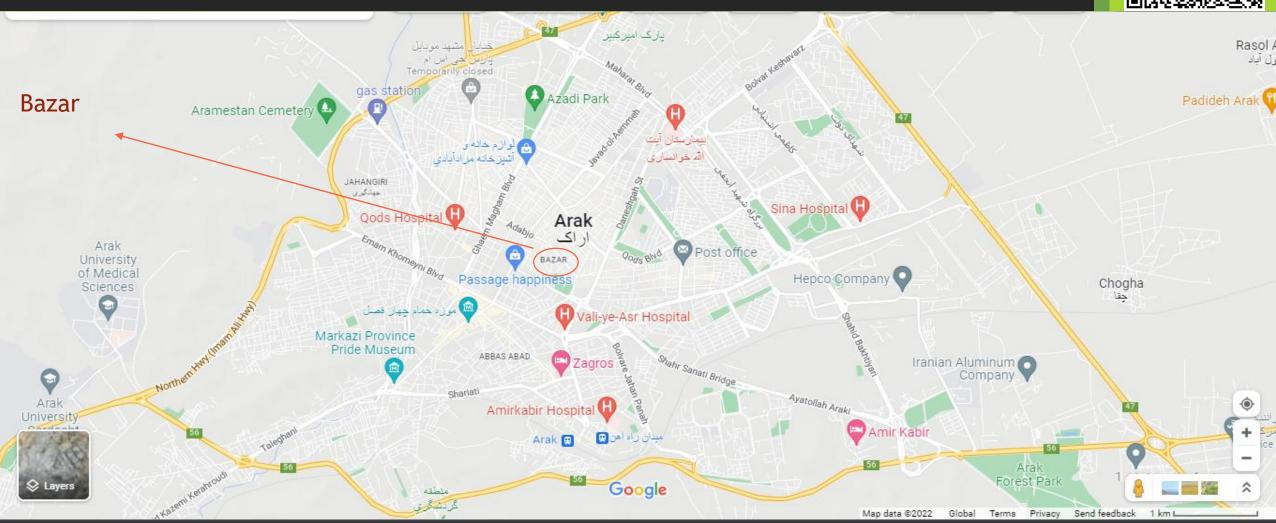
Tourist Attraction:




1-Arak Historic Bazaar Complex:

Address: Markazi Province, Arak, Mohseni Avenue








The Arak Historic Bazaar Complex is one of the first monuments of Arak County. Yet, this large complex consists of bathroom, mosque, school, water reservoir, and caravanserais that belong to the reign of **Fath-Ali Shah Qajar and** was built by Yusef Khan Gorji in the central part of Soltanabad (Arak's old name) in 1813 AD.



Located in the middle of "Chaarsough", this bazaar has two paths of north-south and east-west which is linked to the old gates of the city through four directions. In fact, it has been the most strategic spot in the city in old times.



Arak Bazaar was registered in the list of Iran's National Heritage on November 1, 1976 under the registration number of 1285. Arak Saraye Mehr complex building is one of the oldest and rare caravanserai which designed in old days, away from machine life with a certain elegance in three floors with a domed roof and beautiful interconnected porch for exchange goods and passengers accommodation.



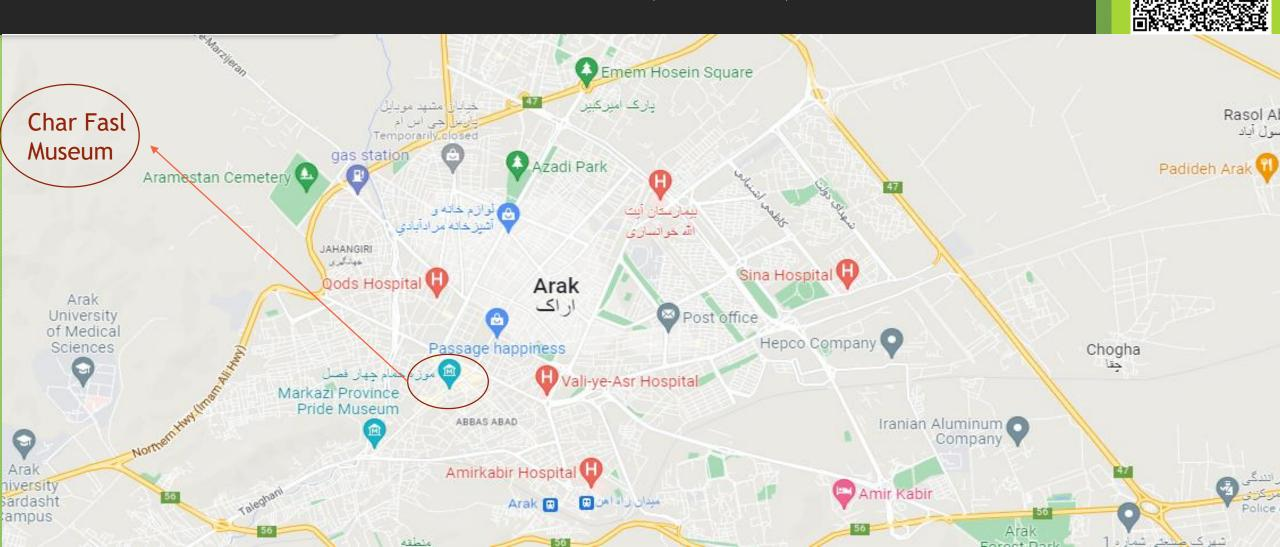
In the environment of this caravanserai, a beautiful blue pool with 8 sides glaring. Now this pool like a handmade pottery painting by an elderly artist, present their beauty to viewers. The existences of caravanserais in Arak market are loveable part of this collection. Mehr caravanserai is a craft museum and a place for local artist to gather together. This beautiful building has a rare architecture in Arak which attracts any viewer comments.




This old building has created by master artist and architectures with a special delicacy for caravans and passersby in the central plateau of Iran to take a rest. Now this beautiful place to stand firm and remain as a legacy of art and a place for artist and creators crafts that put a new life in to this building. The coppersmith combines with artistic and architectural beauties to be a manifestation of today and yesterday art.


2-Chahar Fasl (Four Seasons) Museum:

Address: Markazi Province, Arak, Shahid Beheshti avenue (Abbas Abad)






Four Seasons Bathroom is one of the ancient relics of Arak city from late Qajar period. The building of the bathroom is one of the most beautiful architectural and tile works in Iran in recent centuries that is considered a unique monument in Iranian architecture for its special decorations. This bathroom is the only bathroom in the country that has a specific section for religious minorities.



This invaluable monument was registered in the list of Iran's national monuments on 1356/8/10 with registration number 1339 and was reopened as the museum of archeologic and anthropology in Arak in 1373 after the repairing and reconstruction operations. It receives many aficionados and tourists at the moment.




This museum displays features on the anthropological effects of the province. The structure of the museum, as a relic of the Qajar era is very interesting. The adornments of the said structure is extremely attractive.


3-Sepahdari Seminary:

Address: Markazi Province, Arak, Bazar, Ansar alley





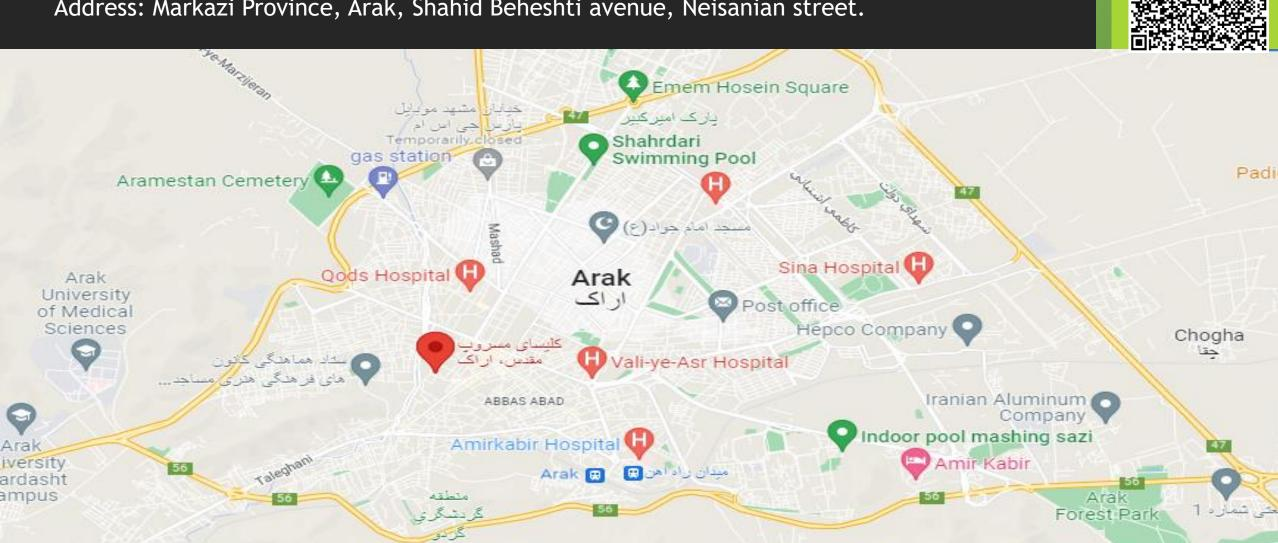
Sepahdari Seminary is one of the historical buildings remaining from Qajar era that was built simultaneously with the establishment of Arak Bazaar to the order of Yousof Khan Gorji, the great sepahdar and founder of Arak City. Sepahdari Seminary is considered the first school established in Arak (Soltan Abad). Sepahdari Seminary is the first urban building adapted from school styles of Safavid era with delicate and elegant tile works of Qajar period which is one of the current buildings in **Arak Bazaar Complex.**



This school was converted into the first school of religious sciences in this city. **Imam Khomeini and** Ayatollah Golpayegani were educated here. It comprises of a mosque, water reservoir and other facilities. It has a comparatively large courtyard with a pool in the center.

Saint Mesrop Church:

Address: Markazi Province, Arak, Shahid Beheshti avenue, Neisanian street.





Saint Mesrop is a Qajar era (1785–1925) church in Arak where the Armenian community of the city worships. Built in 1941, this church has a rectangular plan. The church has several lightwells and two entrances in the south and west. The bell tower is located across from the western entrance. The complex includes a clergy house, prayer hall and a congregation hall.



Saint Mesrop Church was registered as a National Heritage Site in 2001. The favorable economic conditions in Arak and vicinity of Armenian villages of Lilian (from the Khomein environs), Mohajeran and Shazand in this area were among the factors of building this church. This church belongs to the followers of Jesus Christ (PBUH), the Protestant branch, which embraces **Christian on Sundays.**



The church plan is a rectangular acolyte shaped in size of 24.6 x 15.6 meters. It is located eastward to the west and consists of three parts: public, altar and two side chambers adjacent to the altar. In the center of the church, four octagonal columns bear part of the weight of the arches of the porch and the dome of the one-piece. The weight of other domes and vaults is transmitted on the graves.



The altar has been created inside a large, spacious vault, which is about 1 meter taller than the church floor. In the sanctuary of this church, all the images of the holy Mary and his son Jesus Christ are beautifully seen, and the symbol of the crucifix is seen above the painting. For the strength of the church building inside the walls and columns, wooden beams are embedded. The church's exterior facade is decorated with brick. The roof of the church relies on four columns connected by arches to each other and to the walls. The church has several skylights in four directions, with two entrances in the southern and western parts. The bell tower of the church is located in front of the western entrance.

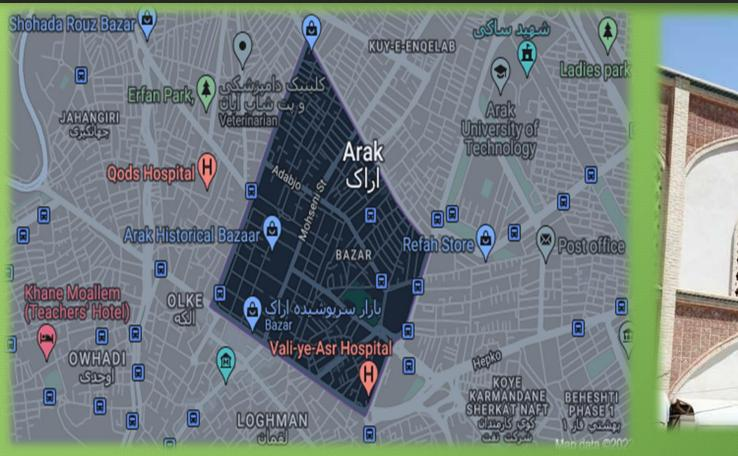


In addition, they cherished the memory of Armenian martyrs throughout history as Armenian martyrs in the Iran_Iraq imposed war, with the construction and installation of a large chapel, on the southwest side of the yard. This church was registered on December 25, 2002, number 3533. Arak has another church called Ammanville, which was built in 1942 and belongs to the **Protestant Armenians**

1- Bazar

Address: Markazi Province, Arak, Mohseni Avenue







Arak Bazar includes clothes, fabrics, jewelry shop, shoe shop, accessory shop, café, book shop, food ingredients and home furniture

1- Golestan Mall

Address: Markazi Province, Arak, Shahid Beheshti avenue







Golestan Mall which is located in city center includes clothes shops, shoe shops, jewelry shops, accessory shops , café and an underground parking lot.

Islami Mall

Address: Markazi Province, Arak, Shahid Beheshti avenue





Islamy complex is in 4 floors. The underground storey is only related to the most granted jewelry shops of the city. The first floor includes clothes shops, accessory shops, and some jewelry shops besides sports shops. The third and fourth floors are specialized for men's clothes and shoes.

Didar Mall

Address: Markazi Province, Arak, Shahid Rajaei avenue







Didar Mall which is the oldest department store in Arak which includes clothes shops, shoe shops, accessory shops. There are classy bridal mesons here, too.

Aseman Complex

Address: Markazi Province, Arak, Mostafa Khomeini avenue





Aseman Complex is not only a mall, but also a great department store which includes some restaursnts, offices and a big hypermarket.

Hospitals





Khansari Hospital

Address: Markazi Province, Arak, at the end of Daneshgah avenue Tell: +988633675001



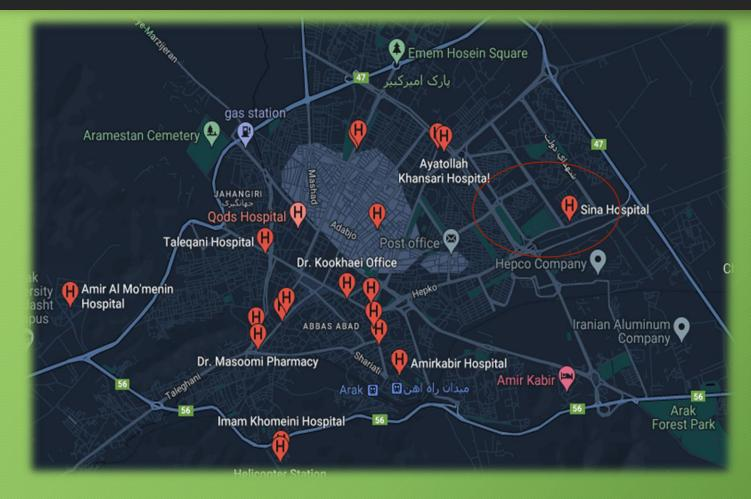




Sina Hospital

Address: Iran, Markazi province, Arak, at the end of Hepco avenue, Shahidan Rajaei boulevard, next to Sadeghieh alley Tell:+988633405







Amirkabir Hospital

Address: Markazi province, Arak, Shahid Shiroodi street Parastar square Tell:+988633130040



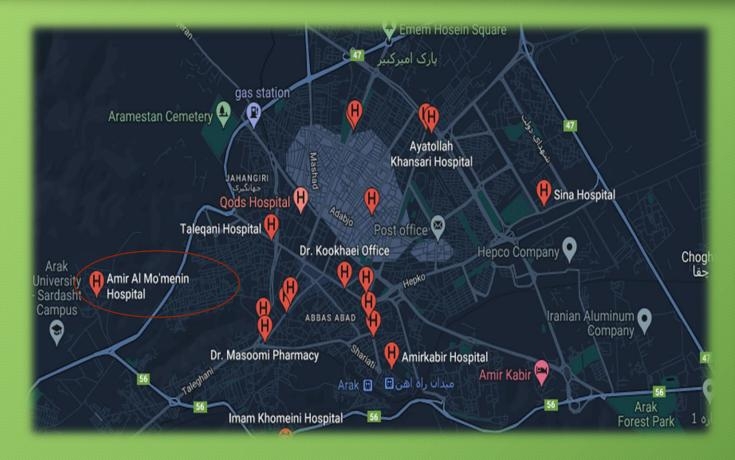




Amiralmomenin Hospital

Address: Markazi province, Arak city, Basij square (Sardasht), next to the medical school Tell:+98**8634173601-10**







Valiasr Hospital

Address: Markazi province, Arak, Valiasr square

Tell:+98**863222004**





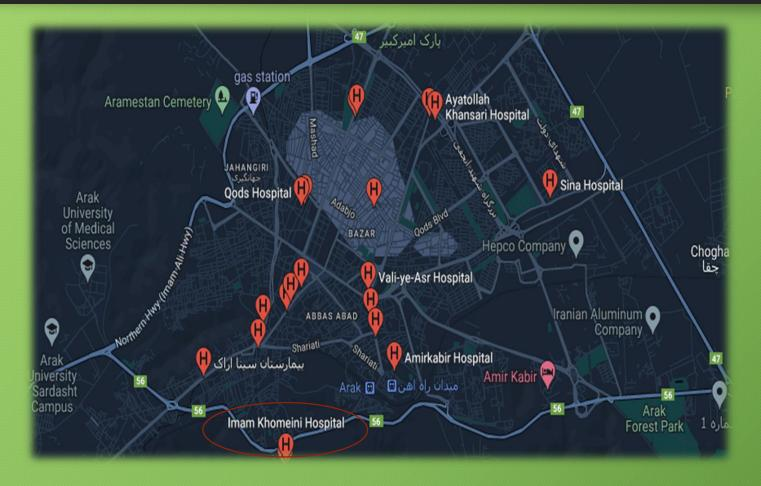


Imam Khomeini Hospital

Address: Markazi province, Arak, the southern ring road in front of Razavi town

Tell:+98**8632782021**







Ghods Hospital Address: Markazi province, Arak, Palestine Street Tell:+988632228065








Accommodations







Amir Kabir Hotel (***)

Address: Markazi province, Arak, Ayatollah Araki Boulevard Tell:+98863124061-71

There is as well a great restaurant and a café in this place.







Payam Hotel $(\star \star \star \star)$

Address: Jihad Street - Phase One (HEPCO) - Behind the Cultural Heritage and Tourism Organization Tell:+988633121241








Aftab Hotel (***)

Address: Markazi province, Arak, Senejan, opposite the Lale park Tell:+988632723333

There is as well a great restaurant and a café in this place.



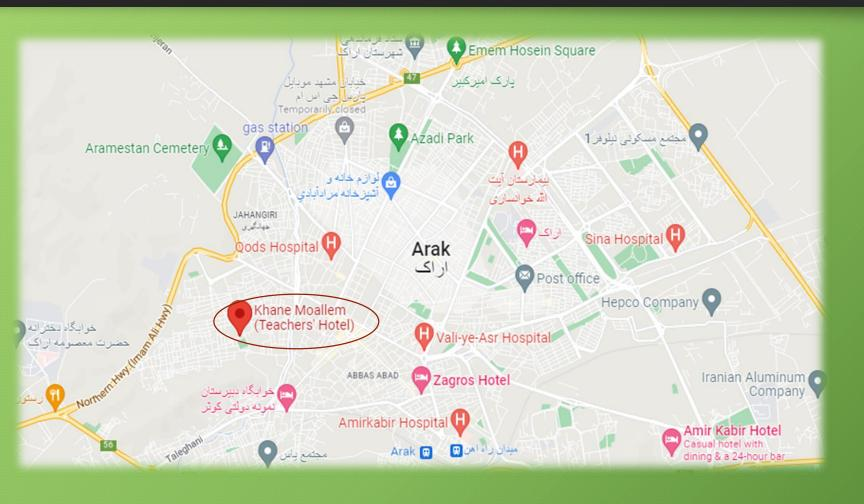




Khane Moallem Hotel (★★★)

Address: Markazi province, Arak, Ali-Ebneabitaleb town Tell:+988632790060







Shopping and Communication across the city



Arak is a quite big city. The variety of shops, markets, supermarkets, malls and department stores is high. Here specifically we go for buying groceries and how to reach these places. Also the whole matter of communication will be followed here.

The city center stores are the most common and economical ones to stop by and shop. They are mostly located at Shora square (exact address: Imam Khomeini and Ghaem Magham Intersection.

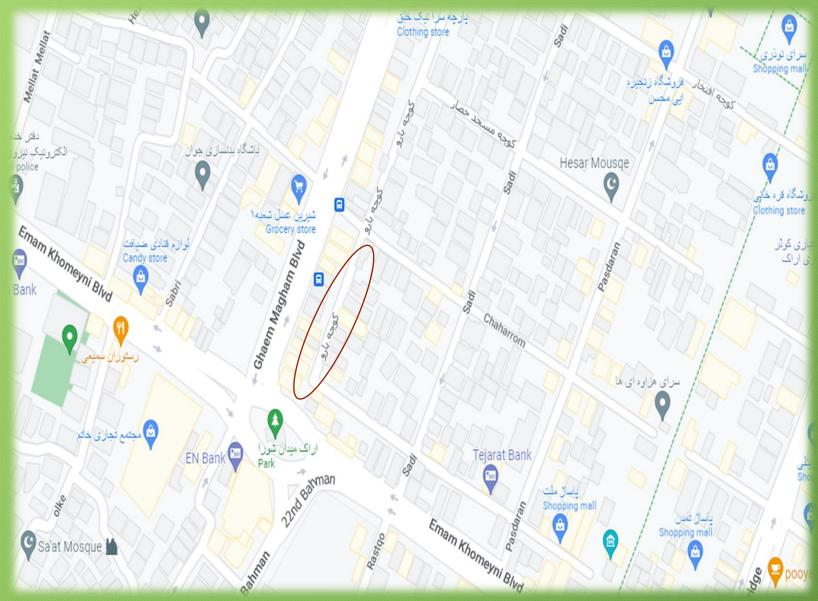
Each kind of food ingredients ranging from spices, groceries, fruits and vegetables, diaries, protein products items and etc. are available there.

There is also a combination of bus stops by which you can reach to every part of the city. So communication to and from this place is so comfortable.



- 1-Ghaem Magham bus station
- 2-Darvaze Tehran bus station
- 3-Malek bus station
- 4-Mokhaberat bus station
- **5-AUMS** bus station
- 6-Bagh Meli bus station
- 7-Mohseni bus station





This is the 'Ghaem Magham' bus staion. Destinations:

- 1- Rahzan Street
- 2- Davaran Street
- 3- Marzijaran
- 4-Jahangiri town
- 5- Hejrat town
- 6- Alghadir town
- 7- Azadegan town
- 8- Amirkabir town
- 9- Sanaye Town
- 10- Hamid Town
- 11- Moshaver Town
- 12- Amin Town
- 13-Ghanat
- 14- Sadeghiye Town
- 15- Sina Hospital
- 16- Ghods Hospital



1

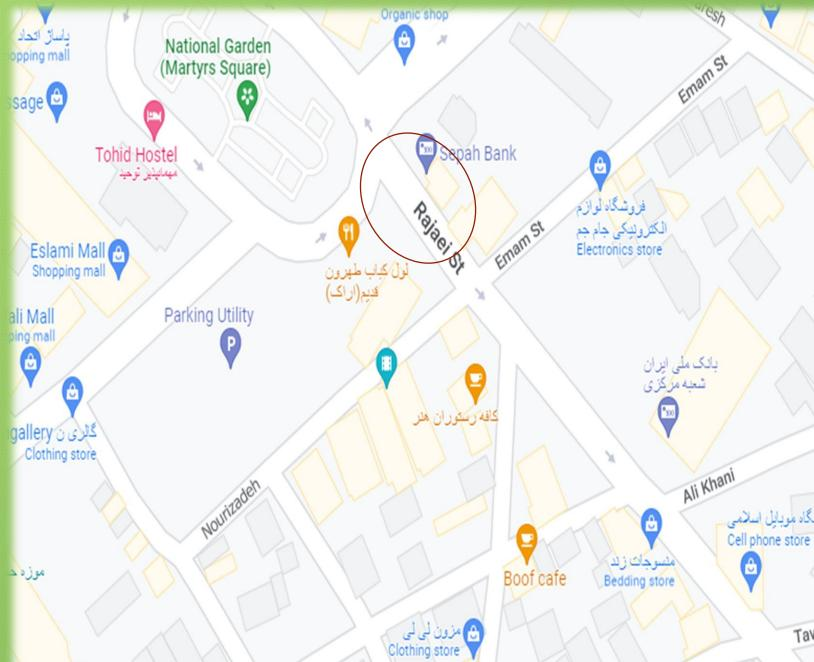


This is the <u>'Sardaran'</u> bus staion.

Destinations:

- 1- Jahanpanah Bulverde
- 2- Maskan town
- 3- Hepko town Phase 1
- 4-Hepko town Phase 2
- 5- Hepko town Phase 3
- 6- Shahid Beheshti town
- 7- Shahr Sanati town
- 8- Khoram Street
- 9-AUMS university
- **10-Hafeziye Town**
- 11- Elahiye Town
- 12-Fatemiye Town
- 13-Mostafa Khomeini Town
- 14- Amir Kabir Hospital
- 15- Amiralmomenin Hospital
- 16- Valiasr Hospital
- 17- Khansari Hospital



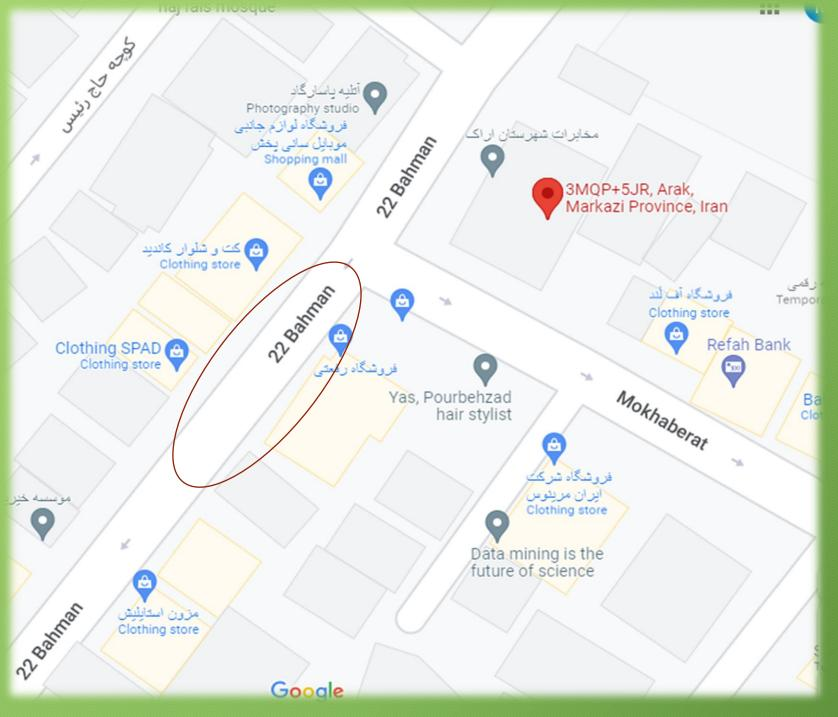


This is the <u>'Malek'</u> bus staion. Destinations:

This bus station reaches you to first "Mohseni St" then "Sardaran bus station" and finally to these destinations:

- 1- Jahanpanah Bulverde
- 2- Maskan town
- 3- Hepko town Phase 1
- 4-Hepko town Phase 2
- 5- Hepko town Phase 3
- 6- Shahid Beheshti town
- 7- Shahr Sanati town
- 8- Khoram Street
- 9-AUMS university
- 10-Hafeziye Town
- 11- Elahiye Town وبالل اسلامي
 - 12-Fatemiye Town
 - 13-Mostafa Khomeini Town
 - 14- Amir Kabir Hospital
 - 15- Amiralmomenin Hospital
 - Tavas 16- Valiasr Hospital
 - 17- Khansari Hospital





This is the 'Mokhaberat' bus staion.

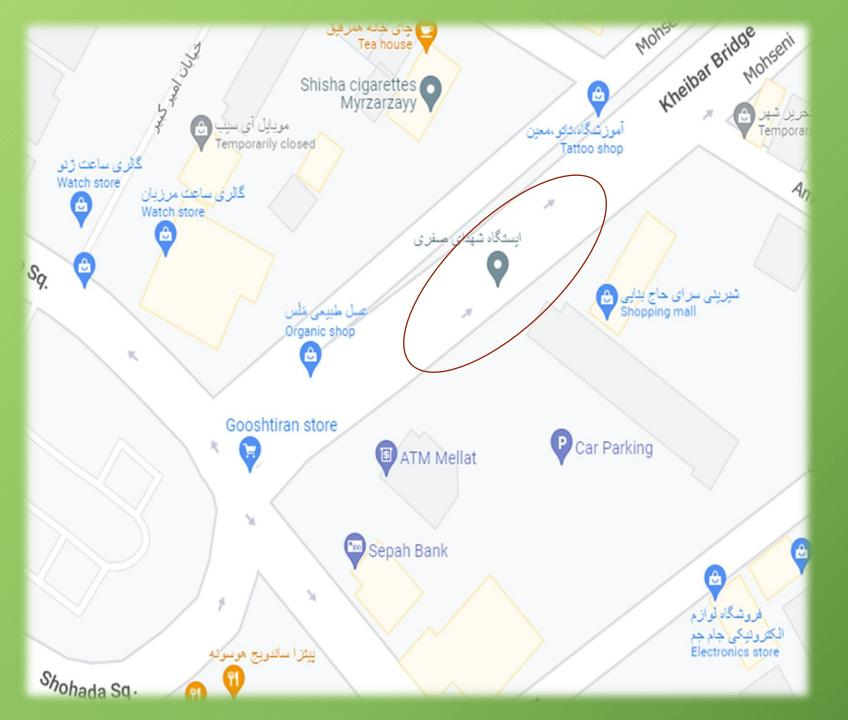
Destinations:

- 1- Karahrood town
- 2- Nabaei town
- 3- Sardasht
- 4-Senejan town
- 5-Taleghani Street
- 6-Imam Square

This is the <u>AUMS'</u> bus staion. You can reach here by bus at "Sardaran" bus station.



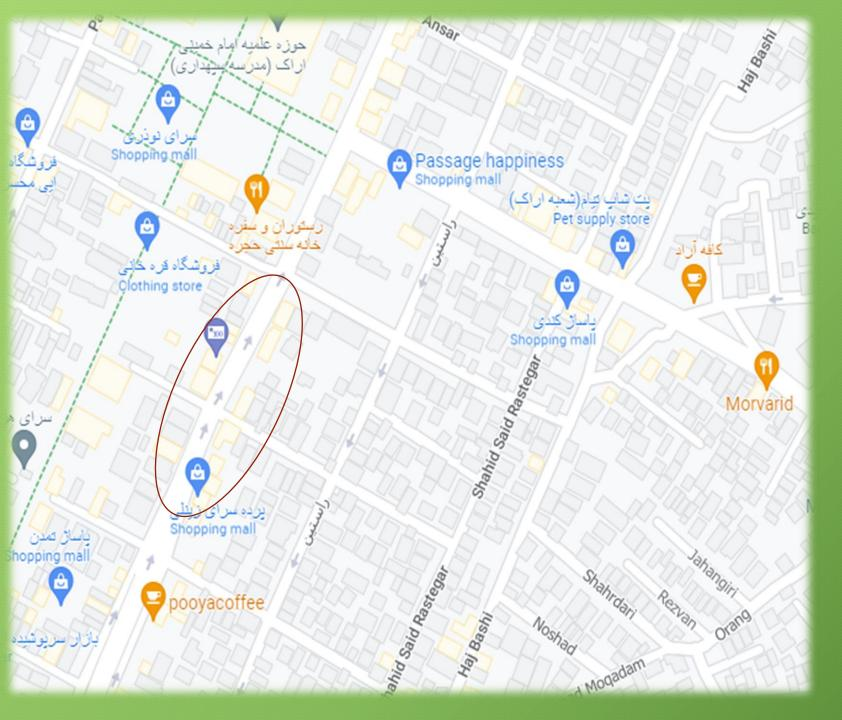




This is the <u>BaghMelli'</u> bus staion.
Destinations:
1-Shohadaye Safari
2-Roodaki Town

3-Khoram Street 4-Valiasr Town





7

This is the <u>BaghMelli'</u> bus staion.

This bus station reaches you to <u>"Sardaran bus station"</u> and finally to these destinations:

- 1- Jahanpanah Bulverde
- 2- Maskan town
- 3- Hepko town Phase 1
- 4-Hepko town Phase 2
- 5- Hepko town Phase 3
- 6- Shahid Beheshti town
- b- Shanid Beneshti towr
- 7- Shahr Sanati town
- 8- Khoram Street
- 9-AUMS university
- 10-Hafeziye Town
- 11- Elahiye Town
- 12-Fatemiye Town
- 13-Mostafa Khomeini Town
- 14- Amir Kabir Hospital
- 15- Amiralmomenin Hospital
- 16- Valiasr Hospital
- 17- Khansari Hospital



Arak Railway Station

Address: Markazi province, Arak, Shahid Shiroodi Avenue, Chahar Sarbaz St., Railway Square

Tell:+98**8632152445**









Arak Railways (Input and Output)

1-The route from Arak to Tehran

2-The route from Arak to Mashhad

3-Arak to Qom train route

4-Arak to Ahvaz train route

5-Arak to Malayer train route

6-Arak to Semnan train route

7-Arak to Shahroud train

route

The route from **Arak to Tehran**

Travel time This journey takes 6.5 hours to reach Tehran Railway Station and the intermediate stations include Qom, Mohammadieh, Tappeh Sefid, Islamshahr, Tehran. The trains on this route are the Alborz three-star coupe train, the three-star 6-board Persian coupe train and the four-star Karkheh coupe train.

The route from Arak to Mashhad

Travel time This trip takes 15 hours to reach Mashhad railway station and among the way stations include Qom, Tehran, Garmsar, Biabank, Damghan, Larestan, Shahroud, Niqab, Neishabour, Kashmar and Mashhad. The only train that travels on this route is a three-star coupe train with 6 Persian boards.

Arak to <u>Oom train route</u>

Travel time This trip takes 2.5 hours to reach the railway station of Qom and passes through the stations along the way including Rahk, Baghik, Saqeh and Qom. The trains on this route are the four-star Karkheh train and the three-star Persian train.

Arak to Ahvaz train route

Travel time This trip takes 11 hours to reach the railway station and from the waypoints including: Arak, Samangan, Shazand, Azna, Doroud, Bishe, Sepiddasht, Tang Haft, Tang Panj, Mazo, Andimeshk, Shush, Haft Tappeh and Ahvaz pass.

Arak to Malayer train route

Travel time This trip takes 2 hours to reach your destination. This route is one of the routes within the province that is performed by a three-star train with 6 Persian boards.

Arak to Semnan train route

Travel time This trip takes 9 hours to reach the destination and the stations of this trip are Arak, Qom, Tehran and Semnan.

<u>Arak to Shahroud train route</u>

Travel time This trip takes 10 hours to reach the destination and passes through stations such as Arak, Qom, Tehran, Semnan and Shahroud.

Arak to Ahvaz train route

Travel time This trip takes 11 hours to reach the railway station and from the waypoints including: Arak, Samangan, Shazand, Azna, Doroud, Bishe, Sepiddasht, Tang Haft, Tang Panj, Mazo, Andimeshk, Shush, Haft Tappeh and Ahvaz pass.

You can buy Train tickets within these websites:

1- https://www.raja.ir/

2-https://www.alibaba.ir/train-ticket

3-https://tikban-com

Arak AIRORT

Address: Markazi province, Arak, Rajai Brothers Martyrs Highway Tell:+98**8633680029**







Arak International airport reaches to destinations out or across the country.
It has flights to countries like Iraq and Syria.
The national flights are ended to Mashhad, Qom, Kish, Shiraz, Qeshm, Tehran, Asaloy



The only Flight Agency to get tickets is:

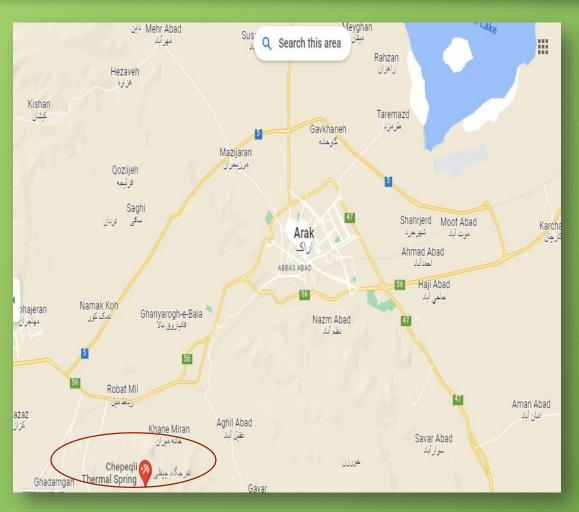
https://www.flytoday.ir/

Natural Attractions



Chepeqli Spring:



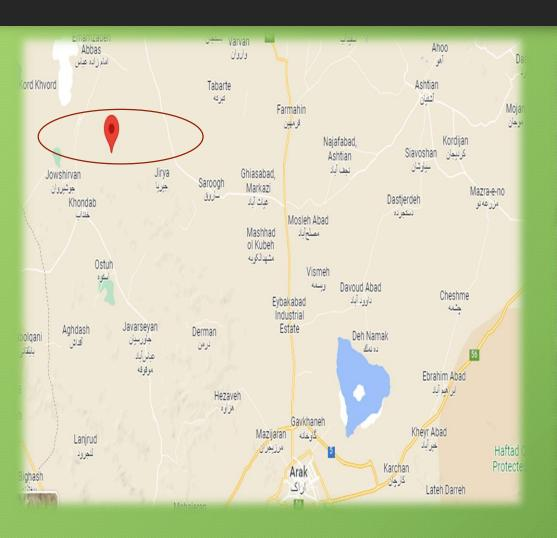





This spring is located in the northern slopes of high mountains of the "Bagh-e Bar Aftab" in the southern road of **Arak- Shazand - Malayer** . This spring is located above a beautiful valley. The clean and delicate mountain climate and the tasty water of spring with it's health benefits attract a number of nature lovers.

Keykhosro Spring (Hak Springhead):



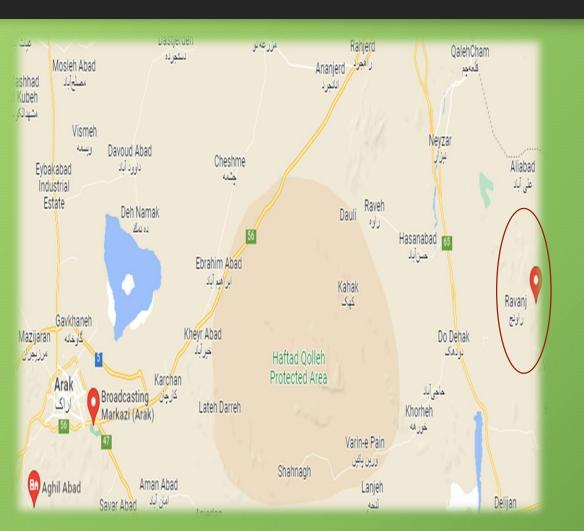




This fountain (or a very large spring) is located in the plain of Kazzaz and on the slopes of Mount Rossvad. The lush green nature of this region attracts a lot of attention.

Sefidkhani Cave:







Sefidkhani Cave is
located 18 kilometers
southwest of Arak on the
road to Senejan near
Khan Miran Village.
Reaching the cave, which
is in Mount Sefidkhani,
requires a 3-hour hike
from Khan Miran Village.
The cave has tent rocks
and beautiful stalactites.

Anjedan Cave:



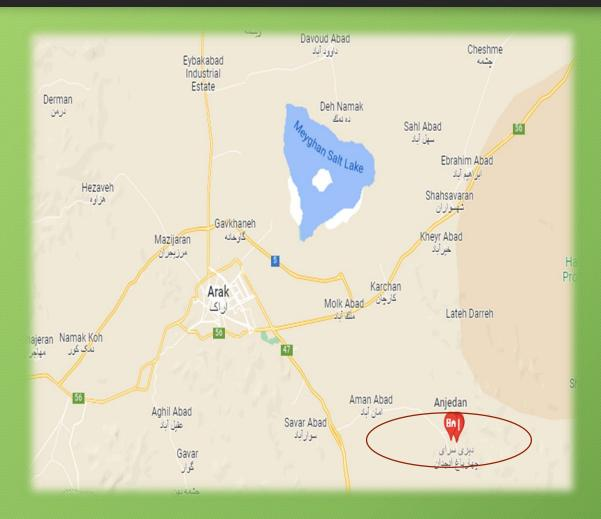





Anjedan Cave is located 40 kilometers southeast of Arak on the road to Khomein near a village of the same name; also it is known for its famous caves and artifacts.

Anjedan Village:







The Anjedan Village, a district of Arak (40 km. east of Arak) is very attractive due to natural beauties, magnificent caves, hunting grounds.

Migan Lake:







Migan Lake is placed to the northeast of Arak and is the final point of the water basin for Arak which absorbs the surface water of the seasonal flood canals. The area of the Migan Lake is between 100-110 square kilometers. In winters the weather is moderate, that is why, many migrant birds com to this lake from colder regions. In the past this lake was named as the Farahan Salt Marsh. A small island is located at the center of this lake. The water of the lake is salty. The plants around the lake are the ones adapted to a dry climate. Due to the migration of birds and suitable climate specially in autumn, this lake is one of the important regions in respect to tourism.

Takht-e Sadat Tourist Area (Karahroud and Senejan Gardens):



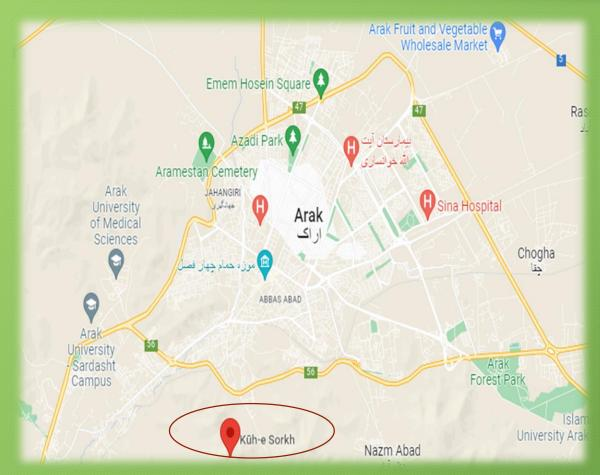





One of the natural attractions with an area of 100 hectares and near the Karahroud and Senejan region. The springs, fruit gardens and Tomb of Sadat-e Karahroud are the local attractions of the region.

Sorkouh (Mount Sorkheh) recreational area:







One of the promenades of the city of Arak is located in the vicinity of the Gerdo valley.

Tourism Area of Gerdou Valley:







This area is 100 hectares in the south of Arak city and has a pristine nature. This area was approved by the government as a tourist destination in 2006. This valley is famed for its pleasant climate, natural beauty and many walnut trees. The area is a popular spot among Arak locals.

Arak Universities

- 1- Arak University of Medical Science
- 2- Arak University
- 3- Arak University of Technology
- 4- Arak Azad University
- 5-Payam Nour University

Arak University of Medical Science





Arak University of Medical Sciences (Iran) is more than 30 years old and is located in Markazi province in the middle of the country with a temperate climate and short access to the capital (Tehran). The university admits students in more than 60 fields of study ranging from medicine, dentistry, pharmacy, nursing, health, rehabilitation and paramedical and etc.

Arak University of Medical Sciences has been operating since 1985 and has 7 faculties, including School of Medicine, Dentistry, Nursing, Pharmacy, Paramedical, Health, Rehabilitation and Shazand School of Nursing.

The School of Medicine, Pharmacy, Nursing and Paramedical are located in the campus of the Great Prophet and the School of Health and Rehabilitation are located in the complex number 2 of the university. The university attracts 150 Iranian and international medical students annually and they start studying here.

There are laboratory facilities including specialized laboratories of anatomy, biochemistry, genetics, microbiology, virology, embryology, physiology and parasitology and mycology.


The university has two special dormitories for international students, Narges dormitory (girls') and Shahid Shokri dormitory (boys'). And currently more than 5,000 students are studying at this university.



School of Medicine



The school began its activities with the goal of education and training for society's required physicians in 1986. Scientific and educational activities are divided into two basic and clinical sciences. Now, the school is absorbing student in Medical PhD, Residency and MA degrees. The school is active in area with 10000 square meters and with welfare facilities such as laboratory, dormitory, library, computer hardware and software services, athletic space and etc.









School of Dentistry



Arak Dental School was opened in September 2012 with 26 students. Currently, the Faculty of Basic Sciences is located in the Prophet Mohammad (PBUH) Academic Complex in Sardasht and the Clinical and Clinical Section of the Faculty in Hepko. They are studying at this college. We intend to train the first line health professionals in the field of dentistry and special forces.

Providing community health by training highly qualified academic and professional skills and Dentistry and Excellence in Talent, in Fifteen Valid Dentistry Knowledge

Let's be Iran.

Faculty of Dentistry, Arak University of Medical Sciences, Tehran, Iran

Desirable for teaching knowledge, skills and professional values in the field of dentistry and

Oral health. We will try to increase, by empowering our people Motivation for instructors and learners, optimization of resources and equipment, and changes in programs Educational To achieve the above mission.









School of Nursing



This school established in 1986 and absorbed students of Midwifery associate degree and Nursing B.S degree, also of Operating Room, Anesthesiology and Family Health of associate degree in 1994.

Anesthesiology and Family Health majors transferred to School of par medicine since 1997.

In midwifery major, associate degree became B.S degree since 2000.

EMS associate degree major began in the second semester 2006-2007 with capacity of 30 students, as semi intensive course. Now, Nursing, Midwifery and Operating Room B.S degree majors and EMS associate degree major is establishing in the school. ICU nursing MA degree also has been established in the school since academic year 2010-11.

School of Rehabilitation



Arak University of Medical Sciences for training young and efficient manpower with the aim of providing services and improving individuals who suffering from mental disorders or physical illness have launched school of Rehabilitation in the Markazi province.

Educational groups:

Occupational Therapy major:

Occupational Therapy is a branch of Rehabilitation Sciences, which the therapist uses a series of activities, techniques, exercises, training, compensatory methods to realize the maximum potential of clients (who are mostly disabled people).

Audiology major:

The major in Iran accepting students up to MD.PhD degree. Audiology domain consists of a set of measures in line with the prevention, evaluation, diagnosis and treatment of disorders of hearings and balance systems. The main branches of audiology are diagnostic, clinical, industrial, rehabilitation and educational branches.

Speech Therapy major:

Speech therapy is one of the majors of medical sciences which lead to a bachelor's degree. During these program students are familiar with speech and language and its role and importance in personal and social skills and learn communication development and its factors influencing.







School of Paramedical



The college of Paramedicine was founded in the first semester of 1998-1999 academic year after separating laboratory sciences from "School of Medicine" and also Family Health and Anesthesia fields from "School of Nursing and Midwifery", so it commenced its activity independently.

After adding Occupational Health field to it in 2004, and also B.S.C in Laboratory Sciences, and Associate degree of Environmental Health in 2007, it was renamed from college to School of Paramedicine. In 2009, bachelor degree of Anesthesia and Lab Sciences was added to this school. The mission of this faculty is to improve the quality of education by creating favorable conditions for teaching and learning in the field of paramedical sciences and performing activities such as planning, directing and conducting research in education, teaching faculty members, empowering human resources, increasing motivation in learners and teachers, use Optimal resources and equipment, change in training programs and continuous evaluation will be achieved.





School of Pharmacy



The school of pharmacology is facilitated with. Laboratories of Biotechnology, Cell Culture, Analysis, Pharmaceutical Chemistry, Chemistry, Microbial Control, Reproduction and Maintenance of Laboratory animals, molecular toxicology, Educational Pharmacology, Research Educational Toxicology, Pharmaceutical Forms, New Drug Delivery Systems, Pharmacy, Tissue Engineering, Industrial, Medical content, HPLC, pharmacognosy, herbarium/

Visual Audio Unit of the School Equipped with Imaging Camera, Video Camera, VCD, Cinema Movie CD Bank

The faculty has 9 departments as follows:

- 1. Biotechnology
- 2. Traditional pharmacy
- 3. Clinical pharmacy
- 4. Medicinal chemistry
 - 5. Pharmaceutics
 - 6. Pharmacognosy
- 7. Toxicology and pharmacology
- 8. Control of medicine and food
- 9-Pharmaceutical nanotechnology





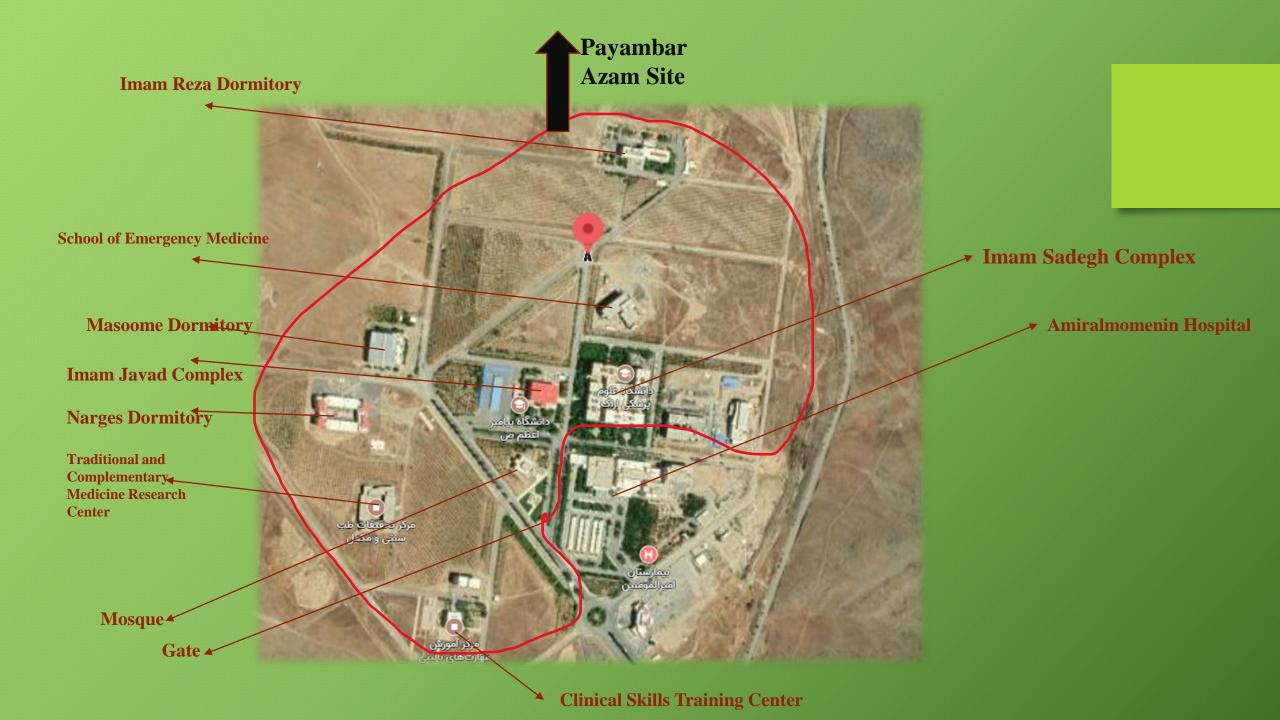


Sardasht (Payambar Azam) Site

Address: Iran, Markazi Province, Arak, Basij Square Tell: +988633136055







Payambar Azam Site:

This site consists of different complexes labeling:

1- Imam Sadegh complex which has four sectors named yellow, blue, green and red wing. (the color of each wing is settled by the color of the doors, windows and curtains.)

The yellow wing includes the officiary part of university. The blue wing includes the nursing school.

The green wing includes the medical education department and some of the classes. *International Affairs Management* is also located at the green wing.

The red wing includes paramedical school and some of the other classes.

There is a <u>bank branch</u> and an <u>ATM</u> in <u>yellow wing</u>. The food department (to reserve food), there is also a small café in this wing.

2- Imam Sadegh Complex: This building is in 3 floors. The <u>students' canteen</u> is located at the first floor where can have lunch.

The second floor consists of 3 parts which are the <u>IT</u> department, the university <u>library and the reading</u> room. Students can borrow books there and also rest and study.

The third floor is the university <u>education department</u> and the <u>machinery office</u>. The <u>Education and</u> Research Vice Chancellors Office is located there, too.

Contact us:

Address: A'lam-Al- Hoda Street, Shahid Shiroodi Street, Arak Markazi Province, Iran.

Email: int.affairs@arakmu.ac.ir

Phone Number: +9886338388268

Fax: =988633133147

Postal Code: 3819693345

Post Office Box: 646

Opening Hours: 7:30 a.m. – 3:30 p.m.

- 98918 5998901
- T.ME/IntArakMU
- @intarakmu

How to reach the university:

To reach the University, where ever across the you were, you can take a taxi online by snap application.

You can download it on AppStore (android) or Play store (iOS)

Another way is taking a taxi on phone.

https://snapp.ir/download/

If you dial 1828 and give your location to the operator, they will send you a taxi in a few minutes.

If you want to take a bus: You can take one of the buses at Malek bus station and get off at Sardaran bus station, there you get on the AUMS buses.

Or you can get to Mohseni bus station and take one of the buses there, then finally you reach Sardaran bus station and get on the AUMS bus station.

Or directly you can get to Sardaran bus station and get on the AUMS university bus.

Emergency numbers:

Police: 110
Emergency Aids: 115
Fire station: 125